windeed

WinDeed Property Report

Township CAMPS BAY, Erf 12345/0

REGISTERED PROPERTY DETAILS

Property Type Erf Number Portion Number Township Registration Division Deeds Office

ERF 12345 0 CAMPS BAY NOT AVAILABLE CAPE TOWN

OWNER DETAILS

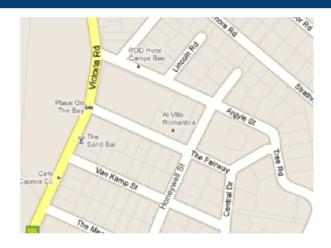
Owner 1 of 1

Person Type Name ID Number Share (%) PRIVATE PERSON DOE JANE 5312319999086 100 Diagram Deed Registered Size Municipality Province Coordinates (Lat/Long) 12542/1974 1,248SQM WESTERN CAPE WESTERN CAPE 6.378768/-33.950587

Title Deed Purchase Date Purchase Price (R) Registration Date T12345/1993 1993/12/31 800,000 1994/01/20

MAPS





PROPERTY INFORMATION Address 21 Montague Street, Bedelia * Primary Use Estate Blaauwberg Village *

Estate	Blaauwberg Village *				
Room Configuration					
Bedrooms	3	Reception Areas	1		
Bathrooms	2 *	Study/Office	1		
Kitchens	1 *				
Internal Finishes	Luxury *				
General Information					
Door Number	38 *	Roof Type	Tile *		
Floor Size (m ²)	38 *	Wall Type	Brick		
Storeys	1	Construction Year	2008 *		
Other Features					
Garages	Number of Garages	Additional Dwellings	YES		
Garden	YES				
Pool	YES				

* Indicates sections where the report has been edited.

MUNICIPAL VALUATIO	N		
Municipal Valuation Zoning Usage	1 350 000 1 DWELLING RES	Valuation Year	2007

Sales shows the details of the most recent transfers and properties for sale in scheme(s) named SCHEME NAME.



Address / Property Description	Siz	e Sales Pi	ice (R) Dista	nce (m)	Sold	Transferred
A 9 VAN KAMP STREET CAMPS BAY	47	7 40,0	00,000	28.257	2008/03/06	2008/06/04
B 1 THE FAIRWAY ROAD CAMPS BAY	49	7 3,5	00,000	70.546	2008/06/17	2008/12/12
C 2 VAN KAMP STREET CAMPS BAY	49	3 6,2	28,000	109.138	2007/04/17	2007/08/01
E 239 HONEYWELL STREET CAMPS BAY	30	2 4,2	00,000	230.302	2007/04/04	2007/07/31
F 4 VAN KAMP STREET CAMPS BAY	31	6,5	00,000	248.198	2008/03/07	2008/06/05
G 7 THE MEWS DRIVE CAMPS BAY	39	5 3,6	00,000	272.862	2008/02/26	2008/05/20
H 15 CENTRAL DRIVE CAMPS BAY	35	9 5,5	00,000	274.927	2007/09/06	2007/11/19
I 6 ARGYLE STREET CAMPS BAY	36	3,0	00,000	284.535	2007/11/11	2008/09/07
J 9 CENTRAL DRIVE CAMPS BAY	49	5 3,0	00,000	284/535	2007/01/16	2007/08/15
K 1 FAIRWAY ROAD CAMPS BAY	49	9 4,5	00,000	321.936	2008/07/04	2008/11/27
1 LINCOLN ROAD CAMPS BAY	69	7 5,1	50,000	325.363	2007/03/06	2007/06/24
N 2 LINCOLN ROAD CAMPS BAY	69	3 16,0	00,000	325.677	2007/07/13	2007/10/25
Properties For Sale						
Address / Property Description	Size (m ²) L	isting Price (R)	Distance (m)	Listed	Pro	perty24 Listing
CAMPS BAY (DETAILS WITHHELD*)	548	5 500 000	205	2000/0	1/12	View

Address / Property Description	Size (m ²)	Listing Price (R)	Distance (m)	Listed	Property24 Listing
CAMPS BAY (DETAILS WITHHELD*)	548	5 500 000	205	2009/01/12	View
9 TREE ROAD CAMPS BAY	530	3 995 000	120	2009/01/28	View
*					

 st The property location has been withheld at the estate agent's request and is not visible in the Sales Map.

Sales Analysis

15 properties used in the analysis. *Note: Where there is no monetary value or extent it has been ignored.*

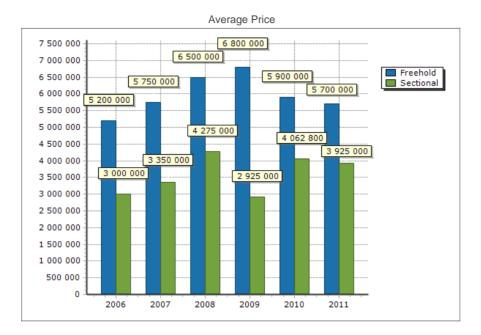
	Price (R)	R/m ²	Extent (m ²)
Highest Priced Property	40,000,000	83,857	477
Average Priced Property	15,254,500	23,526	483
Lowest Priced Property	3,000,000	6,000	495

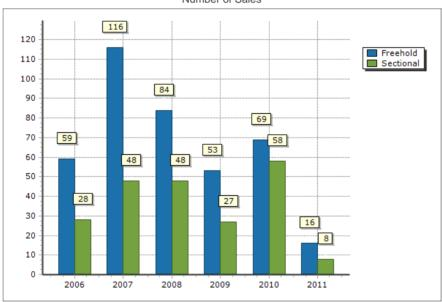
BONDS AND OTHE	R DOCUMENTS	
Document Number	Amount (R)	Holder
65421/2008	1,000,000	ABSA

PROPERTY HISTORY				
Document Number	Amount (R)	Holder		
12345/2003	810,000	ABSA		

AMENITIES				
Name	Туре	Distance (m)		
Promenade Shopping Mall	-	0,266		
Camps Bay PrepSchool	-	0,365		
Police SAPS - Camps Bay	-	0,604		
Booth Memorial Hospital	-	1,212		

The Suburb Trend graphs show the average price and total volume of sales in the suburb.





	Average Freehold Price (R)	Total Freehold Sales	Average Sectional Price (R)	Total Sectional Sales
2006	5,200,000	59	3,000,000	28
2007	5,750,000	116	3,350,000	48
2008	6,500,000	84	4,275,000	48
2009	6,800,000	53	2,925,000	27
2010	5,900,000	69	4,062,800	58
2011	5,700,000	16	3,925,000	8

This report contains information gathered from the **WinDeed database** and we do not make any representations about the accuracy of the data displayed nor do we accept responsibility for inaccurate data. WinDeed will not be liable for any damage caused by reliance on this report and for legal purposes encourage validation on ownership details with the Deeds Office. This report is subject to the terms and conditions of the <u>WinDeed End User</u> <u>Licence Agreement (EULA)</u>.

Number of Sales